LOS OSOS GROUNDWATER BASIN, BASIN MANAGEMENT COMMITTEE

NOTICE OF MEETING

NOTICE IS HEREBY GIVEN that the Los Osos Groundwater Basin, Basin Management Committee Board of Directors will hold a **Regular Board Meeting** at **1:30 P.M.** on **Wednesday, February 15, 2023** at the **Los Osos Community Services District Boardroom,** located at 2122 9th Street, Suite 106, Los Osos, CA 93402 Members of the public may participate in this meeting in person or via teleconference and/or electronically.

For quick access, go to https://us04web.zoom.us/j/778762508
(This link will help connect both your browser and telephone to the call)

If not using a computer, dial 1 (669) 900-6833 or 1 (346) 248-779 and enter 778 762 508

All persons desiring to speak during any Public Comment can submit a comment by:

- Email at danheimel@ConfluenceES.com by 5:00 PM on the day prior to the Committee meeting.
- Teleconference by phone at 1 (669) 900-6833 and enter 778 762 508
- Teleconference by phone at 1 (346) 248-7799 and enter 778 762 508
- Teleconference meeting at https://us04web.zoom.us/j/778762508
- Mail by 5:00 PM on the day prior to the Committee meeting to:

Attn: Dan Heimel (Basin Management Committee) 2122 9th St.
Suite 110
Los Osos, CA 93402

<u>Directors</u>: Agenda items are numbered for identification purposes only and may not necessarily be considered in numerical order.

NOTE: The Basin Management Committee reserves the right to limit each speaker to three (3) minutes per subject or topic. In compliance with the Americans with Disabilities Act, all possible accommodations will be made for individuals with disabilities, so they may participate in the meeting. Persons who require accommodation for any audio, visual or other disability in order to participate in the meeting of the BMC are encouraged to request such accommodation 48 hours in advance of the meeting from Dan Heimel at danheimel@ConfluenceES.com.

BASIN MANAGEMENT COMMITTEE BOARD OF DIRECTORS AGENDA

- 1. CALL TO ORDER
- 2. ROLL CALL
- 3. PLEDGE OF ALLEGIANCE
- 4. BOARD MEMBER COMMENTS

Board members may make brief comments, provide project status updates, or communicate with other directors, staff, or the public regarding non-agenda topics.

5. SPECIAL PRESENTATION

None

6. CONSENT AGENDA

The following routine items listed below are scheduled for consideration as a group. Each item is recommended for approval unless noted and may be approved in their entirety by one motion. Any member of the public who wishes to comment on any Consent Agenda item may do so at this time. Consent items generally require no discussion. However, any Director may request that any item be withdrawn from the Consent Agenda and moved to the "Action Items" portion of the Agenda to permit discussion or to change the recommended course of action. The Board may approve the remainder of the Consent Agenda on one motion.

- a. 2022 Budget Update and Invoice Register
- b. 2023 Budget Update and Invoice Register
- c. Approval of Minutes from November 16, 2022 BMC Meeting

7. PUBLIC COMMENTS ON ITEMS NOT APPEARING ON THE AGENDA

The Basin Management Committee will consider public comments on items not appearing on the agenda and within the subject matter jurisdiction of the Basin Management Committee. The Basin Management Committee cannot enter into a detailed discussion or take any action on any items presented during public comments at this time. Such items may only be referred to the Executive Director or other staff for administrative action or scheduled on a subsequent agenda for discussion. Persons wishing to speak on specific agenda items should do so at the time specified for those items. The presiding Chair shall limit public comments to three minutes.

8. EXECUTIVE DIRECTOR'S REPORT

9. ACTION ITEMS

a. Appointment of BMC Officers for Calendar Year 2023

Recommendation: For the BMC to review the existing officer positions and appoint officers for CY 2023 or provide alternative direction to staff.

b. Draft Fall 2022 Los Osos Basin Lower Aquifer Water Quality Monitoring Results and Updated Chloride Metric

Recommendation: Receive an update on the Draft Fall 2022 Los Osos Basin Lower Aquifer Water Quality Monitoring Results and Updated Chloride Metric.

10. ADJOURNMENT

TO: Los Osos Basin Management Committee

FROM: Daniel Heimel, Executive Director

DATE: February 15, 2023

SUBJECT: Item 6 – Approval of Budget Update/Invoice Register and Meeting Minutes

Recommendations

Staff recommends that the BMC review and consider approval of Budget/Invoice Register and Meeting Minutes or provide alternate direction to Staff.

Discussion

BMC Staff has prepared a summary of costs incurred as compared to the adopted budget and a running invoice register and Meeting Minutes from previous BMC Meetings (see Attachments).

Attachment 1: Cost Summary (January 2022 to Current Date) for Calendar Year 2022 Budget

			Approved				
			Contingency	Updated Allocated			
Item	Description	Budget Amount	Allocation	Budget Amount	Costs Incurred	Percent Incurred	Remaining Budget
	BMC Executive Director Facilitation and Legal Counsel						
1	Contingency	\$90,000		\$90,000	\$62,156.25	69.1%	\$27,844
2	Meeting Expenses - facility rent	\$1,500		\$1,500	\$0.00	0.0%	\$1,500
3	Meeting Expenses - audio and video services	\$6,000		\$6,000	\$1,750.00	29.2%	\$4,250
4	Technical Support/Adaptive Management Services	\$15,000	\$19,676	\$34,676	\$46,195.50	133.2%	-\$11,520
5	Groundwater Monitoring	\$42,000		\$42,000	\$42,732.60	101.7%	-\$733
6	2021 Annual Report	\$56,000	\$1,910	\$57,910	\$57,910.00	100.0%	\$0
7	Grant Pursuit Contingency	\$5,000		\$5,000	\$0.00	0.0%	\$5,000
8	WRFP Study Year 1 (Peer Review)	\$15,000		\$15,000	\$0.00	0.0%	\$15,000
9	Lower Aquifer Monitoring Well Improvement	\$25,000	\$6,514	\$31,514	\$34,527.25	109.6%	-\$3,013
10	Los Osos Creek Stream Gage Rating Curve	\$25,000		\$25,000	\$7,403.40	29.6%	\$17,597
	Subtotal	\$280,500		\$308,600	\$252,675		\$55,925
	10% Contingency (rounded to nearest \$100)	\$28,100					
	Total	\$308,600			\$252,675	81.9%	\$55,925
	LOCSD (38%)	\$117,268					
	GSWC (38%)	\$117,268					
	County of SLO/SLOCFC&WCD (20%)	\$61,720					
	S&T Mutual (4%)	\$12,344					

Attachment 2: Invoice Register for Los Osos BMC for Calendar Year 2022

Vendor	Invoice No.	Amount	Month of Service	Description	Budget Item	Date Executive Director Approved	Date BMC Chairperson Approved	Date BMC Approved
CHG	20211203	\$6,490.00	Dec-21	Annual Report Preparations	6	Jan-22		
CHG	20211204	\$2,534.40	Dec-21	Groundwater Monitoring	5	Jan-22		
CHG	20211205	\$5,076.40	Dec-21	Rating Curve Development		Jan-22		
ConfluenceES	1011	\$5,100.00	Jan-22	BMC Executive Director Services	1		Feb-22	
CHG	20220103	\$20,495.00	Jan-22	Annual Report Preparations	6	Mar-22		
CHG	20220104	\$1,319.40	Jan-22	Groundwater Monitoring	5	Mar-22		
CHG	20220105	\$2,327.00	Jan-22	Rating Curve Development	11	Mar-22		
CHG	20220204	\$15,400.00	Feb-22	Annual Report Preparations	6	Mar-22		
CHG	20220205	\$320.00	Feb-22	Technical Support - Data Request Response	4			Apr-22
ConfluenceES	1018	\$5,700.00	Feb-22	BMC Executive Director Services	1		Mar-22	
CHG	20220303	\$10,740.00	Mar-22	Annual Report Preparations	6	Apr-22		
CHG	20220304	\$1,740.00	Mar-22	Groundwater Monitoring	5	Apr-22		
CHG	20220305	\$1,440.00	Mar-22	Technical Support - Monitoring Well Invest.	4			May-22
ConfluenceES	1026	\$4,050.00	Mar-22	BMC Executive Director Services	1		Apr-22	
CHG	20220405	\$2,545.00	Apr-22	Annual Report Preparations	6	May-22		
CHG	20220406	\$11,370.00	Apr-22	Groundwater Monitoring	5	May-22		
ConfluenceES	1031	\$7,450.00	Apr-22	BMC Executive Director Services	1		May-22	
CHG	20220501	\$3,200.00	May-22	Technical Support - Program C Evaluation	4	Jun-22		
CHG	20220503	\$2,772.00	May-22	Groundwater Monitoring	5	Jun-22		
CHG	20220502	\$1,600.00	May-22	Annual Report Preparations	6			Jun-22
ConfluenceES	1037	\$8,493.75	May-22	BMC Executive Director Services	1		Jun-22	
CHG	20220610	\$1,280.00	Jun-22	Technical Support - Monitoring Well Invest.	4			Jul-22
CHG	20220611	\$640.00	Jun-22	Annual Report Preparations	6			Jul-22
ConfluenceES	1043	\$5,837.50	Jun-22	BMC Executive Director Services	1		Jul-22	
CHG	20220705	\$1,510.00	Jul-22	Technical Support - Monitoring Well Invest.	4			Sep-22
ConfluenceES	1046	\$6,250.00	Jul-22	BMC Executive Director Services	1		Aug-22	-
CHG	20220805	\$1,597.50	Aug-22	Technical Support - ITRC Coordination, LA6	4			Sep-22
ConfluenceES	1050	\$3,900.00	Aug-22	BMC Executive Director Services	1		Sep-22	
CHG	20220905	\$5,128.00	Sep-22	Groundwater Monitoring	5	Oct-22	-	
AGP	14692	\$1,350.00	Sep-22	BMC Meeting Recording Hosting	3	Oct-22		
ConfluenceES	1053	\$6,250.00	Sep-22	BMC Executive Director Services	1		Oct-22	
CHG	20221003	\$12,902.30	Oct-22	Groundwater Monitoring	5	Nov-22		
ConfluenceES	1057	\$5,000.00	Oct-22	BMC Executive Director Services	1			
AGP	14692	\$200.00	Oct-22	BMC Meeting Recording Hosting	3	Nov-22		
SCI	SBS10539	\$9,375.00	Nov-22	Funding Study	NA	Dec-22		

CHG	20221106	\$1,920.00	Nov-22	Technical Support - Program C Evaluation	4	Dec-22		
CHG	20221108	\$8,167.00	Nov-22	Technical Support - GIS Well Database		Dec-22		
CHG	20221108	\$692.00	Nov-22	Technical Support - Lower Aquifer Nitrate		Dec-22		
CHG	20221107	\$4,966.50	Nov-22	Groundwater Monitoring				
ConfluenceES	1061	\$2,725.00	Nov-22	BMC Executive Director Services			Jan-23	
F&T Drilling	36571	\$30,403.65	Dec-22	LA 13 Well Modification				
CHG	20221206	\$4,123.60	Dec-22	LA 13 Well Modification	9			
ConfluenceES	1070	\$1,400.00	Dec-22	BMC Executive Director Services	1		Jan-23	
CHG	20001204	\$15,829.00	Dec-22	Technical Support - GIS Well Database	4	Jan-23		
CHG	20230106	\$865.00	Dec-22	Technical Support - Lower Aquifer Nitrate	4	Jan-23		
AGP	16600	\$200.00	Nov-22	BMC Meeting Recording Hosting	3	Feb-23		
	2022 Total	\$252,675.00						To be approved

Attachment 1: Cost Summary (January 2023 to Current Date) for Calendar Year 2023 Budget

]	Approved				
			Contingency	Updated Allocated			
Item	Description	Budget Amount	Allocation	Budget Amount	Costs Incurred	Percent Incurred	Remaining Budget
1	BMC Administration and Facilitation	\$70,000		\$70,000	\$0.00	0.0%	\$70,000
2	BMC Legal Counsel	\$20,000		\$20,000	\$0.00	0.0%	\$20,000
3	Meeting expenses: Audio and video services	\$1,000		\$1,000	\$0.00	0.0%	\$1,000
4	Technical Support/Adaptive Management Services	\$15,000		\$15,000	\$1,005.00	6.7%	\$13,995
5	2023 Groundwater Monitoring	\$48,500		\$48,500	\$0.00	0.0%	\$48,500
6	2022 Annual Report	\$65,000		\$65,000	\$13,850.60	21.3%	\$51,149
7	WRFP Study Peer Review - Year 1	\$15,000		\$15,000	\$0.00	0.0%	\$15,000
8	New "Skyline" Monitoring Well	\$85,000		\$85,000	\$0.00	0.0%	\$85,000
9	Los Osos Creek Stream Gage Rating Curve	\$17,000		\$17,000	\$0.00	0.0%	\$17,000
	Subtotal	\$336,500		\$336,500	\$14,856		\$321,644
	5% Contingency	\$16,825					
	Total	\$353,325			\$14,856	4.2%	\$338,469
	LOCSD (38%)	\$134,264					
	GSWC (38%)	\$134,264					
	County of SLO/SLOCFC&WCD (20%)	\$70,665					
	S&T Mutual (4%)	\$14,133					
			·		<u> </u>		
			·		<u> </u>		

Attachment 2: Invoice Register for Los Osos BMC for Calendar Year 2023

Vendor	Invoice No.	Amount	Month of Service	Description	Budget Item	Date Executive Director Approved	Date BMC Chairperson Approved	Date BMC Approved
CHG	20221205	\$2,342.00	Dec-22	Annual Report Preparations	6	Jan-23		
CHG	20230104	\$11,508.60	Jan-23	Annual Report Preparations	6	Feb-23		
CHG	20230105	\$1,005.00	Jan-23	Technical Support: AEM Survey	4			
	2023 Total	\$14,855.60						To be approved

BASIN MANAGEMENT COMMITTEE BOARD OF DIRECTORS

Agenda Item 6b: Minutes of the Meeting of November 16, 2022

The following is a summary of the actions taken at the Basin Management Committee Board of Directors Meeting.

The official record for the meeting is the recording that can be found at:

https://slo-span.org/static/meetings-LOBMC.php

Agenda Item	Discussion or Action
1. Call to Order	Director Zimmer called the meeting to order at approximately 1:30 PM.
2. Roll Call	Daniel Heimel, Executive Director, called roll to begin the meeting. Director Reineke,
	Director Reely, Director Cesena, Director Zimmer
3. Pledge of Allegiance	
4. Board Member Comments	None
5. Special Presentation	Los Osos CSD Water Resiliency Intertie Project (0:06)
6. Consent Agenda	Public Comment (8:43)
	Becky McFarland
6a. 2022 Budget Update and	Patrick McGibney
Invoice Register	
	Board Action 6a and 6b and 6c (13:00)
6b. Approval of Minutes	Approve Consent Agenda with direction to modify the 2023 Budget Updates to include
from October 19, 2022 BMC	additional information on re-allocated funds, when applicable.
Meeting	Motion: Director Cesena
	Second: Director Reely
6c. Updated Minutes from	Ayes: Director Reineke, Director Reely, Director Cesena, Director Zimmer
September 21, 2022 BMC	Nays: None
Meeting	Abstain: None
	Absent: None
7. Public Comments on	Public Comment (15:15)
Items Not Appearing on the	Patrick McGibney
Agenda	Becky McFarland
8. Executive Director's	Public Comment (26:03)
Report	Patrick McGibney
	Emily Miggins
	Becky McFarland
9. Action Items	
9a. Calendar Year 2023 BMC	Recommendation : 1) approve the proposed Calendar Year 2023 BMC Budget; 2) approve
Budget	Calendar Year 2023 BMC Executive Director and Hydrogeologist Consultant Proposals; or
	3) provide alternate direction to staff.
	Public Comment (47:30)
	Charlie Cote
	Becky McFarland
	Deborah Howe
	Emily Miggins

	Board Action (1:05:00) 1) approve the proposed Calendar Year 2023 BMC Budget and Consultant Proposals with the modification to Attachment 1 of the Staff Report to remove the statement "to replace the LA 10 (Rosina Well) in the Chloride Metric." Motion: Director Reely Second: Director Cesena Ayes: Director Reineke, Director Reely, Director Cesena, Director Zimmer Nays: None Abstain: None Absent: None
10. Adjournment	Meeting adjourned at approximately 3:00 PM. The next regularly scheduled meeting is Wednesday, December 16 th , 2022, at 1:30 PM.

TO: Los Osos Basin Management Committee

FROM: Dan Heimel, Executive Director

DATE: February 15, 2023

SUBJECT: Item 8 – Executive Director's Report

Recommendations

Staff recommends that the Committee receive and file the report and provide staff with any direction for future discussions. <u>Sections of the Executive Director's Report that have been updated or significantly changed from the previous meeting's version are underlined.</u>

Discussion

This report was prepared to summarize administrative matters not covered in other agenda items and to provide a general update on staff activities.

Presentations

10/14/2022 – The Executive Director provide a presentation to the Regional Water Quality Control Board to provide an update on the condition of the Los Osos Basin.

Funding and Financing Programs to Support Basin Plan Implementation

SGM Implementation Grant: This grant program is administered by the California Department of Water Resources (DWR) to provide funding for projects that encourage sustainable management of groundwater resources that support Sustainable Groundwater Management Act (SGMA) and/or invest in groundwater recharge projects for surface water, stormwater, recycled water, and other conjunctive use projects. Round 1 funding was provided to Critically Overdrafted (COD) Basins. The Round 2 solicitation occurred in December 2022. Eligible applicants for Round 2 included Groundwater Sustainability Agencies or agencies within adjudicated basins. However, the Round 2 solicitation was limited to applicants that are located in Medium, High and COD basins. The Los Osos Basin is currently prioritized as Very Low priority as a result of conditions being met under sub-component C of the Draft SGMA 2019 Basin Prioritizations (i.e. non-adjudicated pumping is less than 9,500 acre-feet per year) and thus did not appear to be eligible for Round 2 SGM Implementation Grant Funding.

Prop 1 GWGP: The Prop 1 GWGP Round 3 solicitation was released on July 6th, 2021 with Concept Proposals due September 7th, 2021. However, as indicated in the January 2018 BMC meeting, the State Board confirmed that seawater intrusion mitigation projects under Program C are eligible for low interest loans but are not currently eligible for grants under the Proposition 1 Groundwater Grant Program (GWGP). New wells in the upper and lower aquifer are viewed as aquifer management, not

aquifer clean-up as defined by the State, therefore we will need to look for future funding rounds and other opportunities. Aquifer clean-up projects (e.g. Community Nitrate Facility, Upper Aquifer Capture and Treatment) could be considered for pursuing grant funding through this program. Unfortunately, this is the 3rd and last round for this Program and they are only looking to fund implementation projects (i.e. projects that have design, CEQA and other planning components completed and are ready for construction), not planning projects.

IRWM: The Program A upper aquifer well at 8th Street was submitted by Los Osos CSD to the local IRWM process in 2019 as part of the Round 1, Prop 1 Implementation Grant cycle and was subsequently selected to be a part of the application for the current funding opportunity. The application for this grant was submitted in December 2019 and the Project was included in the Department of Water Resource's July 2020 Final Funding Award List for the full grant request (\$238,000). Prop 1, Round 2 Implementation grant cycle has been initiated and the Call for Projects opened on April 7th, 2022 and closed April 28th, 2022. The BMC did not submit any projects as it was determined that there were not projects that were sufficiently far enough along to be competitive for this grant opportunity.

Prop 1 SWGP: The concept of urban storm water recovery at 8th and El Moro was ranked in the County Stormwater Resource Plan. The Project is labeled as "Capture and Reuse of Storm Water" and listed as a Los Osos Community Services District project. The Stormwater Resource Plan can be found here: https://www.slocounty.ca.gov/Departments/Public-Works/Committees-Programs/Stormwater-Resource-Plan.aspx. The Project is additionally described in the following locations:

- It is described here in our SWRP Appendix 4B under "Capture and Reuse of Storm Water" at 9th and El Morro: https://www.slocounty.ca.gov/Departments/Public-Works/Forms-Documents/Committees-Programs/Stormwater-Resource-Plan/Documents/SWRP-Appendix-4-B-Identified-Project-and-Program-D.pdf
- It is ranked here on our SWRP website on the SWRP Project List link under "Capture and Reuse of Storm Water": https://www.slocounty.ca.gov/Departments/Public-Works/Forms-Documents/Committees-Programs/Stormwater-Resource-Plan/Documents/SWRP-Program-Master-Project-Info-2020-04-16.pdf
- It is also on the IRWM Project list under "Capture and Reuse of Storm Water": https://www.slocounty.ca.gov/Departments/Public-Works/Forms-Documents/Committees-Programs/Integrated-Regional-Water-Management-(IRWM)/Current-IRWM-Full-Project-List_20220322.pdf

Grant funding may be available through the Prop 1 Storm Water Grant Program (SWGP). However, the application period for Round 2 of SWGP funding has closed. Information about the Storm Water Grant Program can be found here:

https://www.waterboards.ca.gov/water issues/programs/grants loans/swgp/prop1/

WRFP: The State Water Resource Control Board (SWRCB) increased the amount for Water Recycled Program Planning (WRFP) grants from \$75k to \$150k. This could provide a grant funding opportunity to advance Basin Plan initiatives, with a reduced cost to the community of Los Osos, through preparation of a Recycled Water Facilities Planning Study (RWFPS). Potential scope items for the RWFPS could include:

- Transient Groundwater Model Development
- Soil Aquifer Treatment (SAT) Assessment
- Broderson/Creek Discharge Scenario Analysis
- Stormwater and Perched Water Recovery Project Feasibility Study
- Adaptive Management Groundwater Modeling
- RWFPS Report Development

Recent communication with the SWRCB Representatives confirmed that this funding program is still fully funded and WRFP grants are available. On 2/11/2022 the Los Osos Community Services District (Los Osos CSD) submitted an application for a WRFP grant to develop a transient model and analyze recycled water and supplemental water projects to improve the sustainability of the Los Osos Basin (WRFP Study) and is still waiting for notification. At its May 5th, 2022 Meeting the Los Osos CSD approved the RFP for the WRFP Study and is waiting on approval of the grant before releasing it. The LOCSD was recently contacted by the SWRCB representatives asking if they would like to resubmit their application for a larger grant amount. The SWRCB is increasing the grant award amount from \$150k to \$250k. Accessing this additional grant funding would provide the BMC with an opportunity to improve the quality of the model and further analyze recycled water and other supplemental water supply opportunities. Los Osos CSD and BMC Staff submitted and updated grant application to request additional grant funding for the WRFP Study. Los Osos CSD was notified of the award of the grant in January 2023 and all the required documents were signed and fully executed. The Los Osos CSD Board approved the release of the RFP in May 2022 so CSD staff will be working with BMC staff to initiate the process.

Status of BMC Initiatives

DWR AEM Survey: In December 2022, BMC Staff were notified that the Los Osos Basin would be included in the Department of Water Resources (DWR) upcoming Statewide Airborne Electromagnetic (AEM) Survey in April 2023. To assist DWR in preparing flight lines for the AEM Survey, BMC Staff provided DWR with lithologic information for the Los Osos Basin and prepared an Area of Interest Map (attached). The data collected during the AEM survey will improve DWR and the BMC's understanding of local groundwater resources and seawater intrusion. Additional information on DWR's Statewide AEM Survey Project can be found here:

https://water.ca.gov/Programs/Groundwater-Management/Data-and-Tools/AEM

Sustainable Yield: At its October 27th, 2021 Meeting, the BMC unanimously approved a Sustainable Yield estimate of 2,380 AFY for Calendar Year 2022 and these actions will be documented in the 2021 Annual Report. Prior to the beginning of Calendar Year 2023, the BMC is tasked with establishing a Sustainable Yield estimate for 2023. At its October 19th, 2023 Meeting, the BMC unanimously approved retaining the current Sustainable Yield estimate of 2,380 AFY for CY 2023 for the following reasons: 1) No new infrastructure, not already considered in the 2022 Sustainable Yield Estimate, has been constructed; 2)

estimates for the development of the Broderson Mound and long-term average rainfall were updated and incorporated into the CY 2022 Sustainable Yield Estimate and are not anticipated to change significantly on a year-over-year basis; 3) no significant hydrogeologic investigations have been conducted that would warrant an update to the steady-state groundwater model utilized to develop the Sustainable Yield Estimate.

Los Osos Basin Well Database: Cleath-Harris Geologists (CHG) completed the development of the Los Osos Basin Well Database and after review by BMC and BMC Party Staff it will be presented to the BMC at a future meeting.

Basin Metric Evaluation: Analysis of potential modifications to the Basin Metric's is currently on hold. Proposed modifications to the metrics were provided to BMC Party Staff for review. However, BMC Party Staff requested that potential improvements to the existing BMC Monitoring Program (i.e. modifications to an existing wells or a new monitoring well) be evaluated prior to modifying the Basin Metrics. Recommendations regarding potential improvements to the Basin Monitoring Network will be brought to the BMC at a future meeting, followed by potential modifications to the Basin Metrics.

Transient Groundwater Model: At its October 27th, 2021 Meeting, the BMC authorized the preparation of a Water Recycling Funding Program Grant Application and to request access to the \$150,000 of funding that the County budgeted for a transient groundwater model for Los Osos. The Los Osos CSD will be the lead agency for the grant on behalf of the BMC. The grant application was submitted to the SWRCB by Los Osos CSD on 2/11/2022 for \$150k in grant funds and the County approved providing \$150k to the Los Osos CSD for a Transient Model for the Los Osos Basin. After receiving approval from the SWRCB, the Los Osos CSD will solicit proposals from consulting firms through an RFP process to procure the necessary services to develop the model and complete the WRFP Study. See update under WRFP Grant above.

Lower Aquifer Nitrate Investigation:

Wellhead Survey: At its October 27th, 2021 Meeting, the BMC authorized Twin Cities Surveying to survey additional wells in Los Osos Basin and for BMC Staff to request that the County survey the wells in their monitoring program. Both Twin Cities Surveying and the County completed their wellhead surveys in November and December. BMC monitoring network wellhead elevations are now up to date.

Lower Aquifer Monitoring Evaluation: At its October 27th, 2021 Meeting, the BMC authorized CHG to evaluate the feasibility and cost of modifying existing wells or construction a new monitoring well(s) to improve monitoring of Zone E water quality. BMC Party Staff evaluated the potential to fund a new monitoring well in 2022, but there is not sufficient budget. BMC Party Staff will target including a new monitoring well in the Calendar Year 2023 Budget. At the September 21st, 2022 BMC Meeting, the BMC authorized funding for modifications to the Ferrell Well (LA 13) to improve its ability to monitor seawater intrusion in Zone E. The Los Osos CSD contracted with Filiponi and Thompson Drilling to complete the modifications in December 2022, see attached Well Completion Report for additional

detailed information. Sampling data from this new well will be incorporated into the BMC's annual groundwater monitoring program and included in future Annual Monitoring Reports.

Program C Adaptive Management: At its April 20th, 2022 Meeting, the BMC approved CHG to evaluate the re-inclusion of the 3rd Well into Program C. Additional detail regarding the history of the 3rd Program C Well is available in the April 20th, 2022 BMC Agenda Packet. CHG is currently evaluating the anticipated increase in the Sustainable Yield that the 2nd and 3rd Program C Wells would provide utilizing the criteria for calculating the Sustainable Yield approved by the BMC at their October 27th, 2021 Meeting. Results from this evaluation will be presented to BMC Party Staff and then to the BMC at a future meeting.

Status of Basin Plan Implementation and Funding Plans

The BMC has requested an integrated funding plan for project implementation and BMC monitoring and administration. BMC Staff and BMC Party Staff have formed a Funding and Organizational Working Group to identify and evaluate potential future funding and organization structures for the BMC and implementation of the Basin Plan. Consistent with the Basin Plan, the Working Group is identifying and evaluating funding and organizational structures that will provide a long-term mechanism for funding BMC Administration and Basin Plan Implementation costs and that allocate costs equitably amongst all who benefit from the Basin's water resources.

The Working Group reviewed previously completed analysis on BMC funding and organization structures, documenting the different alternatives and identifying data/information gaps that may require outside technical support. At its October 27th, 2021 Meeting, the BMC approved a proposal from SCI Consulting Group to provide an updated funding options analysis and assessment evaluation. SCI has prepared a draft Technical Memorandum (TM), that includes their evaluation of funding alternatives and findings from the funding model. The draft TM was shared with the BMC at the July 27, 2022 Meeting and the BMC requested that Staff return with additional information on the BMC's options for moving forward. BMC Staff worked with SCI to develop a Work Plan and Budget to assist the BMC in understanding the key decision points, timeline and costs for establishing a more formal organizational and funding structure. A roadmap for how the BMC could implement a special tax was provided to the BMC at the October 19th, 2022 Meeting and the BMC provided direction for the Executive Director to work with BMC Party Staff to further discuss different options for a JPA with or without a special tax, strategies to educate the community about the proposed tax and its benefits and bring additional information back the BMC at a future meeting.

JPA Formation: Staff level discussions continue to focus on the need for, and benefits of, forming a JPA, see table below, to assist with implementation of the Basin Plan.

Table 1. JPA Formation Considerations

Р	ros	C	ons
•	Common ownership of basin assets	•	Complexity and community perception
•	Ability to contract for services as an entity	•	Potential for difficulty in formal
			proceedings - less nimble
•	GSWC can participate as a director	•	More difficult to exit/change if needed
•	Could cover entire limits of basin for		
	funding		
•	If carefully done, incremental costs could		
	be limited to insurance and up-front legal		
	expenses		
•	Ability to carry-over funds from one		
	budget year to another		

As indicated in previous meetings, it was determined that GSWC could serve as an appointed JPA director without forming a separate Mutual Water Company entity, which would simplify the process.

Discussions with BMC Party Staff indicate that the BMC Parties would like to execute the Implementation Plan initiative to first develop a roadmap for the BMC and then evaluate the potential formation of a JPA or other governance structure once there is a more defined plan for future BMC initiatives.

BMC Legal Counsel – At the December 15, 2021 BMC Meeting, the BMC included in the authorization of the Calendar Year 2022 Budget \$20,000 for Legal Counsel Contingency to be included in Executive Director's Budget. The BMC additionally authorized the Executive Director to utilize up to \$5,000 before requiring BMC approval and for the Executive Director to provide updates on legal counsel spending in the Executive Director's Report. A Request for Qualifications (RFQ) was approved by the BMC at its April 20th, 2022 Meeting and subsequently released to solicit legal counsel representation for the BMC. BMC Staff received seven Statements of Qualifications (SOQs) and BMC Party Staff interviewed four legal firms. At the September 21st, 2022 BMC Meeting the BMC approved selection of RWG Law to provide contract legal services for the BMC.

Program B Implementation Process and Funding: The existing nitrate removal facility owned by GSWC is intended to serve existing development, so it is likely that a Program B facility intended for future development would be jointly owned by either a JPA or by one of the public agencies.

- Likely next steps for the implementation of Program B projects include:
 - Technical Studies to validate and update cost estimates
 - Siting Studies to identify project locations
 - AB 1600 analysis to evaluate funding options relative to future development in coordination with the Los Osos Community Plan
 - Environmental Review (CEQA)

o Land Use Permitting (e.g. Coastal Development Permits, etc.)

Land Use Planning Process Update

Guide to Planning Information for Development in Los Osos:

This website is intended to provide planning information outlining what type of development is currently allowed within https://www.slocounty.ca.gov/Departments/Planning-Building/Grid-Items/Community-Engagement/Communities-Villages/Los-Osos.aspx.

Topics covered include but are not limited to:

- Which types of permit applications are currently being accepted for processing
- Status of the building moratorium and waitlist for undeveloped parcels in the sewer service area (still in place)
- Status of the Communitywide Habitat Conservation Plan

Los Osos Retrofit-to-Build Program (Title 19 Water Offset Requirement) Update:

Maddaus Water Management Inc. is preparing a study to update water usage estimates for urban and rural residences sourcing water from the Los Osos Groundwater Basin, propose new water conservation measures for the retrofit-to-build program, and estimate remaining water savings potential for the community. The project timeline was extended to secure usable results and facilitate a thorough exploration of potential water conservation measures. Maddaus and County Planning staff are planning and preparing a technical memorandum describing the analysis carried out in the study. Scheduling updates will be posted at: https://www.slocounty.ca.gov/Departments/Planning-Building/Grid-Items/Community-Engagement/Active-Planning-Projects/Los-Osos-Water-Offset-Study.aspx#:~:text=Los%20Osos%20Water%20Offset%20Study%20The%20County%20has,is%20anticipa ted%20to%20be%20completed%20in%20March%202022.

Los Osos Community Plan:

The Los Osos Community Plan is being reviewed by the California Coastal Commission and a hearing date has not yet been scheduled. In the meantime, the County is meeting with BMC staff to discuss potential policy changes considering ongoing basin monitoring and Basin Plan program implementation efforts. On December 15, 2020, the County Board of Supervisors adopted the Los Osos Community Plan ("LOCP") update and Final Environmental Impact Report ("FEIR"). The LOCP policies are still subject to change based on California Coastal Commission review. The LOCP and FEIR considered by the Board on December 15 are available at: https://www.slocounty.ca.gov/LosOsosPlan-1.aspx.

Background

The Board authorized preparation of this update on December 11, 2012. A series of community outreach meetings to unveil the Community Plan were conducted in the Spring of 2015. The plan was prepared to be consistent and coordinated with the draft groundwater basin management plan and the draft Habitat Conservation Plan ("HCP"). The draft Environmental Impact Report was released on September 12, 2019; comments were due December 11, 2019. A Community Meeting on the Draft Environmental Impact Report for the LOCP, HCP, and associated Environmental Documents was held on

October 28, 2019. The Final Environmental Impact Report and Public Hearing Draft were released on June 8, 2020. The Planning Commission held hearings on July 9, 2020, August 13, 2020, and October 8, 2020. At the October 8, 2020 hearing, the Planning Commission recommended approval of the Plan to the Board of Supervisors.

Coastal Zone Accessory Dwelling Unit (ADU) Ordinance:

On March 21, 2023, the County BOS will review Coastal Commission's suggested modifications. Please use the following link to access the agenda when it is published:

https://www.slocounty.ca.gov/Home/Meetings-Calendar.aspx Meetings-Calendar - County of San Luis Obispo. The Coastal Commission's suggested modifications approved at their February 11, 2022 meeting are available at: https://www.coastal.ca.gov/meetings/agenda/#/2022/2 (Agenda Item # 16a). Significant suggested modifications include not allowing ADUs within the Los Osos Groundwater Basin boundary and/or within the Los Osos Groundwater Basin Plan Area.

Los Osos Vacation Rental Ordinance:

On June 7, 2022, the County Board of Supervisors held a hearing and adopted a resolution to accept the California Coastal Commission's suggested modifications to the Los Osos Vacation Rental Ordinance. On July 14, 2022 the Coastal Commission certified the Los Osos Vacation Rental Ordinance, as part of the Local Coastal Plan.

The Los Osos Vacation Rental Ordinance includes a standard to encourage reducing water usage: "A minimum of one water conservation sign shall be posted in each restroom and kitchen of the dwelling. Water conservation signs shall encourage occupants to reduce water usage by stating (a) the importance of conserving water in Los Osos and (b) ways in which occupants can reduce the amount of water used during the stay. Water conservation signs hall be created and posted utilizing County approved language." Coastal's suggested modifications approved at their February 11, 2022 meeting are available at: https://www.coastal.ca.gov/meetings/agenda/#/2022/2 (Agenda Item # 16b).

Los Osos Wastewater Project Flow and Connection Update

The following table summarizes flows from the LOWRF based on the available data. Past flows have been revised. The plant has a complicated method of calculating effluent flows, which has been confusing and they are in the process of correcting.

LOWRF Wastewater and Recycled Water Flows

					Sea	Giaco-	Construction	Ag User	Discharge/ Recycled Water Delivery
Year	Month	Influent	Broderson	Bayridge	Pines	mazzi	Water	S	Total (AF)
2022	Jan	х	46	1.2	1.3	0.0	0.0	0.0	48
2022	Feb	41	34	1.3	5.8	0.0	0.0	0.1	41
2022	Mar	45	32	1.5	4.0	0.0	0.0	0.2	38
2022	Apr	43	38	1.4	4.7	0.0	0.0	0.2	44
2022	May	45	29	1.7	9.1	0.0	0.0	0.3	40
2022	Jun	43	27	1.6	11	0.0	0.3	0.3	40
2022	Jul	44	32	1.6	10.8	0.0	0.1	0.4	45
2022	Aug	45	32	1.8	7.7	0.0	0.0	0.4	42
2022	Sept	43	39	1.7	3.9	0.0	0.0	0.3	45
2022	Oct	44.7	37.8	1.3	5.0	0.0	0.0	0.6	44.9
2022	Nov	43.8	44.4	1.3	2.3	0.0	0.1	0.3	48.4
2022	Dec	46.3	45.8	1.0	0.4	0.0	0.0	0.0	47.2
Т	otal	528.8	437.0	17.4	66.0	0.0	0.5	3.1	523.5

Enforcement: A list of properties that were not connected were transferred to County Code Enforcement and Notice of Violations were issued last year in Feb. 2019. That list was about 70 properties. As of 5/12/2021, the sewer service area has a 99.4% connection status with a total of 36 properties not yet connected. Of those, one is not required to connect because there is no_structure (demolished), 18 have expired building permits, and the rest have an open Code Enforcement case.

The County has assigned staff in code enforcement to Los Osos. Expired permits did not receive a Code Enforcement case because those properties have their own noticing process through the Building Department which, if not corrected, could result in a Notice of Violation.

Recycled Water Connections: The County approved \$350,000 in funding from the American Rescue Plan Act of 2021 for connecting new users to the LOWRF Recycled Water System. Additional funding was approved for improvements at the LOWRF and the Broderson Leach field.

Water Conservation Update

Rebate Update: Average indoor water usage for 2021 was estimated to be 38 gpd per person and remains at that number currently.

The Sustainable Groundwater Management Act (SGMA)

SGMA Overview: SGMA took effect on January 1, 2015.¹ SGMA provides new authorities to local agencies with water supply, water management or land use responsibilities and requires various actions be taken in order to achieve sustainable groundwater management in high and medium priority groundwater basins. Los Osos Valley Groundwater Basin (Los Osos Basin) was subject to SGMA based on the 2014 Basin Prioritization by the California Department of Water Resources (DWR) that listed the Los Osos Basin as high priority and in critical conditions of overdraft.²

Basin Prioritization: On December 18, 2019, DWR released the SGMA 2019 Basin Prioritizations. Basins or subbasins reassess to low or very low priority basins or subbasins are not subject to SGMA regulations. A summary of DWR's Final SGMA Prioritizations for the Los Osos Area Subbasin and Warden Creek Subbasin are listed below:

- Los Osos Area Subbasin is listed as very low priority for SGMA³ and in critical conditions of overdraft⁴
- SGMA does not apply to the portions of Los Osos Basin that are adjudicated provided that certain requirements are met (Water Code §10720.8).
- Warden Creek Subbasin is listed as very low priority for SGMA³

For more information on DWR's basin boundary modification and prioritization process, please visit: https://water.ca.gov/Programs/Groundwater-Management/Basin-Prioritization

Additional Attachments:

1. Updated Status of Basin Plan Programs

2. DWR AEM Survey Area of Interest Map

3. Modified Ferrell Well (LA 13) Well Completion Report

¹ On September 16, 2014, Governor Jerry Brown signed into law a three-bill legislative package, composed of <u>AB 1739 (Dickinson)</u>, <u>SB 1168 (Pavley)</u>, and <u>SB 1319 (Pavley)</u>, collectively known as SGMA

² SGMA mandates that all groundwater basins identified by DWR as high- or medium-priority by January 31, 2015, must have groundwater sustainability agencies established by June 30, 2017. The act also requires that all high- and medium-priority basins classified as being subject to critical conditions of overdraft in Bulletin 118, as of January 1, 2017, be covered by groundwater sustainability plans, or their equivalent, by January 31, 2020. Groundwater sustainability plans, or their equivalent, must be established for all other high- and medium-priority basins by January 31, 2022.

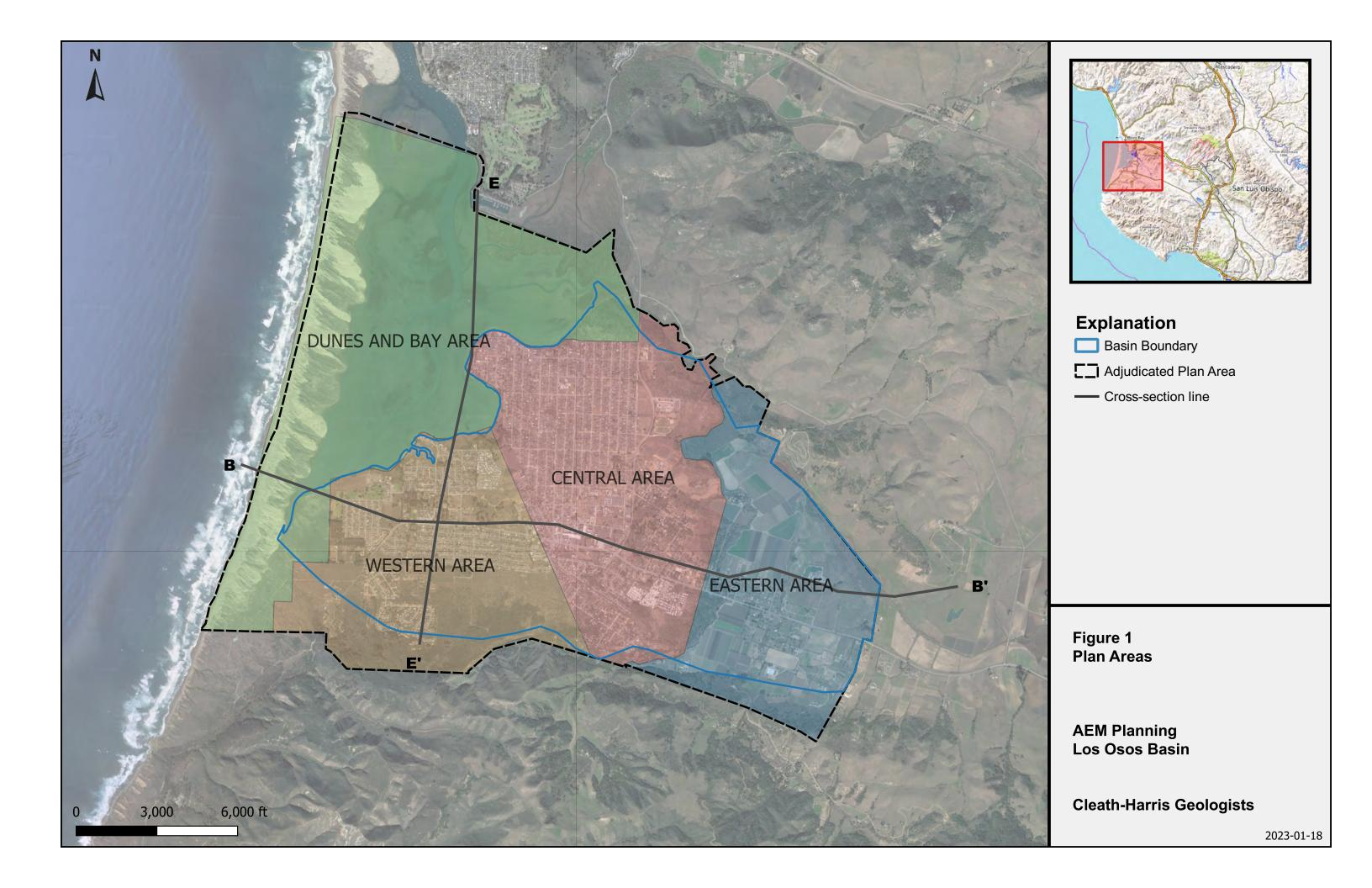
³ As noted by DWR, the priority for the subbasin has been set to very low (0 total priority points) as a result of conditions being met under sub-component C of the Draft SGMA 2019 Basin Prioritizations.

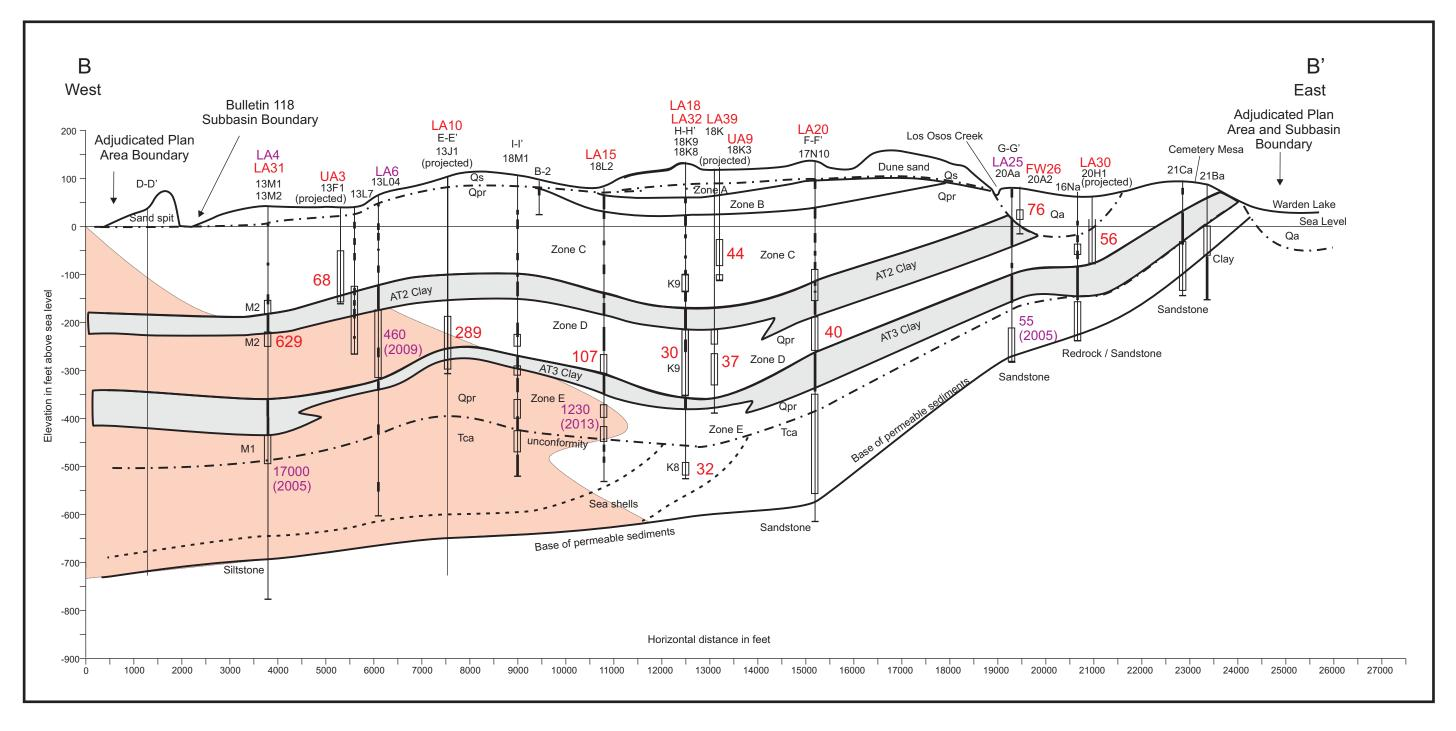
⁴ Critical conditions of overdraft have been identified in 21 groundwater basins as described in Bulletin 118 (Water Code Section 12924). Bulletin 118 (updates 2003) defines a groundwater basin subject to condition of critical overdraft as: "A basin is subject to critical conditions of overdraft when continuation of present water management practices would probably result in significant adverse overdraft-related environmental, social, or economic impacts."

Update on Status of Basin Plan Infrastructure Projects

Program Name	Project Name	Parties Involved	BMC Budgeted Amount	Funding Status	Anticipated Planning/Pre- Construction Cost	Anticipated Capital Cost	Status/Notes
Program A – Shift groundwater	Water Systems Interconnection	LOCSD/ GSWC	NA	NA	NA	NA	Completed
production from Lower Aquifer to	Upper Aquifer Well (8 th Street)	LOCSD	NA	Fully Funded	NA	\$307,000	The 8 th St. Upper Aquifer Well is fully operational.
Upper Aquifer	South Bay Well Nitrate Removal	LOCSD	NA	NA	NA	NA	Completed
	Palisades Well Modifications	LOCSD	NA	NA	NA	NA	Completed
	Blending Project (Skyline Well)	GSWC	NA	NA	NA	NA	Completed
	Water Meters	S&T	NA	NA	NA	NA	Completed
Program B - Shift groundwater	LOCSD Wells (Upper Aquifer)	LOCSD		Not Funded	TBD	BMP: \$2.7 mil	Project not initiated
production from Lower Aquifer to	GSWC Wells (Upper Aquifer)	GSWC		Not Funded	TBD	BMP: \$3.2 mil	Project not initiated
Upper Aquifer	Community Nitrate Removal Facility	LOCSD/GSWC/S&T	TBD	Partial, GSWC portion funded	TBD	GSWC: \$1.23 mil	GSWC's Program A Blending Project might be capable of expanding to be the first phase of the Program B Community Nitrate Removal Facility.
Program C - Shift production within	Expansion Well No. 1 (Los Olivos)	GSWC	NA	NA	NA	NA	Completed
the Lower Aquifer	Expansion Well No.	LOCSD		LOCSD	TBD	BMP: \$2.5 mil	The well construction and development activities are completed; the water
from the Western	2 (Lower Aquifer)						transmission main design is complete, and that phase of the project will go out to
Area to the Central							bid in March. The well equipping phase is in design and is scheduled to be
Area of the Basin							completed mid-April. Completion of all phases of the project is estimated to be
							June 2024.
	Expansion Well 3 (Lower Aquifer) and LOVR Water Main Upgrade	GSWC/LOCSD		Cooperative Funding	TBD	BMP: \$1.6 mil	This project has been deferred under Adaptive Management.
	LOVR Water Main Upgrade	GSWC		May be deferred	TBD	BMP: \$1.53 mil	Project may not be required, depending on the pumping capacity of the drilled Program C wells. It may be deferred to Program D.
	S&T/GSWC Interconnection	S&T/ GSWC		Pending	TBD	BMP: \$30,000	Currently on hold pending further evaluation of the project.

Program Name	Project Name	Parties Involved	BMC Budgeted Amount	Funding Status	Anticipated Planning/Pre- Construction Cost	Anticipated Capital Cost	Status/Notes
Program D - Shift							Currently being considered for deferment through Adaptative Management. BMC
production within							to review on an annual or semi-annual basis.
the Lower Aquifer							
from the Western							
Area to the Eastern							
Area of the Basin							
Program M –	New Zone D/E	All Parties	NA	NA	NA	NA	Completed
Groundwater	lower aquifer						
Monitoring Plan	monitoring well in						
	Cuesta by the Sea						
Program U - Urban	Creek Discharge	All Parties				TBD	These activities are currently on hold.
Water	Program						
Reinvestment	8 th and El Moro	All Parties				TBD	These activities are currently on hold.
Program	Urban Storm Water						
	Recovery Project						





Aquifer Zones: Zone A - Perched Aquifer Zone B - Transitional Aquifer Zone C - Upper Aquifer Zone D - Lower Aquifer (shallow) Zone E - Lower Aquifer (deep) Well data point

18M1 Well ID

Clay layer

Well screen

Clay layers not shown at projected wells

Formation:
Qa - alluvium
Qs - dune sand
Qpr - Paso Robles Formation
Tca - Careaga Formation

Cross-section alignment shown in Figure 1

LA31 - LOBP Monitoring Network ID

310 - Chloride concentration in mg/L (Fall 2021)

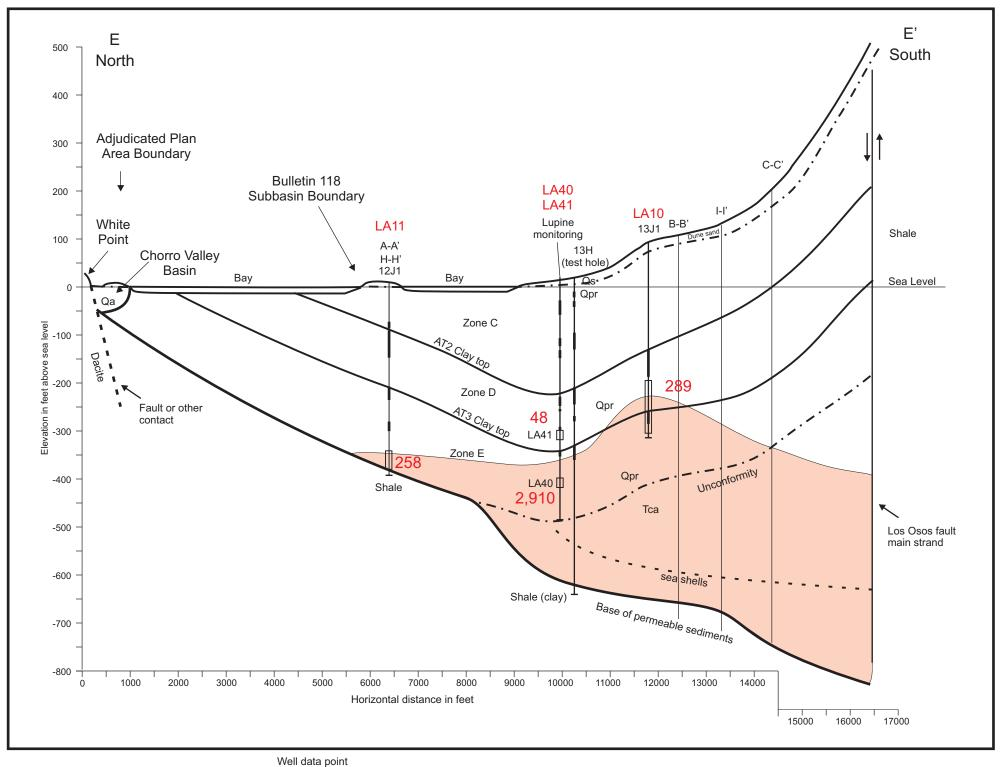


460 - Historical Chloride concentration in mg/L (year listed)

Figure 19

Seawater Intrusion Front Cross-Section B-B' Los Osos Groundwater Basin 2021 Annual Report

Cleath-Harris Geologists



Aquifer Zones: Zone A - Perched Aquifer

Zone B - Transitional Aquifer Zone C - Upper Aquifer

Zone D - Lower Aquifer (shallow) Zone E - Lower Aquifer (deep)

12J1 Well ID Clay layer ←Well screen

Formation: Qa - alluvium Qs - dune sand

Qpr - Paso Robles Formation Tca - Careaga Formation

Cross-section alignment shown in Figure 1

LA31 - LOBP Monitoring Network ID

289 - Chloride concentration in mg/L (Fall 2021)

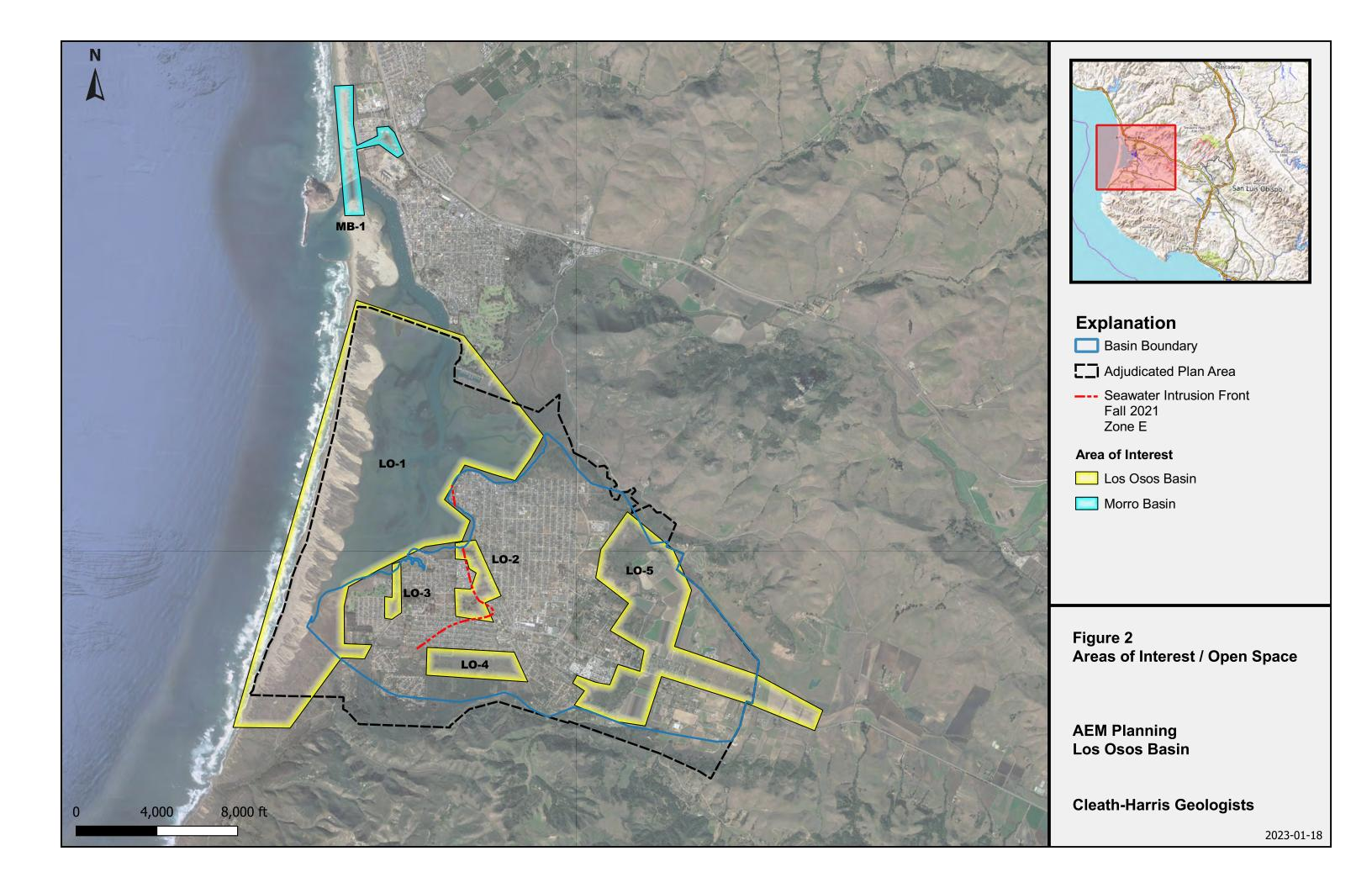


Estimated extent of seawater intrusion (Fall 2021)

Figure 20

Seawater Intrusion Front Cross-Section E-E' Los Osos Groundwater Basin 2021 Annual Report

Cleath-Harris Geologsts



State of California

Well Completion Report Form DWR 188 Submitted 1/11/2023 WCR2023-000386

Owner's Well Number LA13						Date Work Began	12/21/20	22	Date	e Work Ended	12/28/2022	
Local P	ermit Agen	icy Sa	ın Luis	Obispo Co	ounty Environm	nental Health Services						
Second	lary Permit	Agency				Permit Number	2022-09	0		Permit Date	12/15/2022	
Well	Owner	(must	rem	ain cor	nfidential p	oursuant to Wate	r Code 1	3752)	Pli	anned Use	and Activity	
Name		OS CSD	,						Activity	Other - MONI	TORING	
Mailing	Address	2122 9	TH ST	Γ					lanned Us	se Monitor	ing	
		#102										
City	LOS OSOS	}				State CA	Zip 93	402				
	Ŧ					Well Loca	ation	li di				
Addres	s 1927	7TH ST						APN	074-25	1-006		
City	LOS OSC	os			Zip 93402	2 County San L	uis Obispo	Towns	ship 3	0 S		
Latitud	e 35	18		57.2399	N Longit	ude -120 50	8.88	W Range				
	Deg.	Min.		Sec.	-	Deg. Min.	Sec.	- Sectio	***************************************	- M1D:		
Dec. La	at. 35.31	59			Dec. L	ong120.8358			ne Meridia d Surface		abio	
Vertica	I Datum				 Horizontal	Datum WGS84			ion Accura			
Locatio	n Accuracy	/		L	— .ocation Detern	nination				nination Metho	d	
				N	Method			.,				
		Bo	reho	ole Info	rmation		Wa	iter Level	and Yi	eld of Cor	mpleted Well	
Orienta	ition Ver	tical				Specify	Depth to fire	st water		(Feet b	pelow surface)	
Drilling	Method	Direct Ro	otary		Orilling Fluid	- 11	Depth to St				40/00/000	
							Water Leve		99.3 (Fe (GF	•		
Total D	epth of Bor	ring 5	37		F	eet II	Estimated \ Test Length			PM) Test Ty _l urs) Total Dr		
Total D	epth of Co	mpleted \	Well _	537	F	inat II	*May not be representative of a well's long term yield.					
						Casing	S					
Casing #	Depth from Feet to		Casii	ng Type	Material	Casings Specificatons	Wall Thickness (inches)	Outside Diameter (inches)	Screen Type	Slot Size if any (inches)	Description	
1	0	510	Blank	k	PVC	OD: 2.875 in. SDR: SCH 80 Thickness: 0.276 in.						
1	510	530	Scree	en	PVC	OD: 2.875 in. SDR: SCH 80 Thickness: 0.276 in.		:	Saw Cut	0.02		
			Gran Co			Annular Ma	41-1					
						Annular Ma	iteriai			I		
	from face to Feet	Fill			Fill [*]	Гуре Details	Details Filter P				Description	
0	3	Ceme	ent	Portland	Cement/Neat (Cement		4 ° ° ° ° ° ° ° ° ° ° ° ° ° ° ° ° ° ° °	:			
3	377	Filter F	Pack	8 x 20			SAND					
377	499	Bento	nite	Other Be	ntonite ,			ii~	() ()	CHIPS		
499	533	Filter Pack 8 x 20					SAND					

CHIPS

Bentonite

Other Bentonite

537

533

Other Observations:		

		Borehole Diameter (inches)	
0	537	12	

		Certificatio	n Statement		
٦	I, the under	signed, certify that this report is complete and	d accurate to the best of m	y knowledge a	and belief
ı	Name	FILIPPONI-THO	OMPSON DRILLING	INC	
┨		Person, Firm or Corporation			
الـ		P O BOX 845	ATASCADERO	CA	93423
		Address	City	State	Zip
	Signed	electronic signature received			32680 ense Number

	D	WR I	Jse	Only	,			
CSG#	State Well Number		Si	te Cod	le	Loc	al Well N	lumber
La	titude Deg/Min/Sec	N :		Lor	 ngitu	l l l	/Min/S	W
TRS:								
APN:								

TO: Los Osos Basin Management Committee

FROM: Dan Heimel, Executive Director

DATE: February 15, 2023

SUBJECT: Item 9a: Appointment of BMC Officers for Calendar Year 2023

Recommendations

For the BMC to review the existing officer positions and appoint officers for CY 2023 or provide alternative direction to staff.

Discussion

The adopted Rules and Regulations (January 2016) for the BMC require appointment of the Committee's officers as noted in the excerpt below from Section 4.2:

Appointment of Officers. The officers shall be appointed annually by, and serve at the pleasure of, the Basin Management Committee. Officers shall be elected at the first Basin Management Committee meeting, and thereafter at the first Basin Management Committee meeting following December 1 of each year. An Officer may serve for multiple consecutive terms. Any Officer may resign at any time upon written notice to the Basin Management Committee. The Secretary or Treasurer may be removed and replaced by an affirmative decision of the Basin Management Committee.

The current BMC officers are as follows:

Director Ochylski: Chairperson
Director Zimmer: Vice Chairperson

Director Reineke: Secretary Director Gibson: Treasurer TO: Los Osos Basin Management Committee

FROM: Dan Heimel, Executive Director

DATE: February 15, 2023

SUBJECT: Item 9b – Draft Fall 2022 Los Osos Basin Lower Aquifer Water Quality Monitoring

Results and Updated Chloride Metric

Recommendations

Receive an update on the Draft Fall 2022 Los Osos Basin Lower Aquifer Water Quality Monitoring Results and Updated Chloride Metric.

Discussion

Please find the attached Draft Fall 2022 Los Osos Basin Lower Aquifer Water Quality Monitoring Results and Updated Chloride Metric for the Los Osos Basin. As described in Section 5.14 of the Stipulated Judgment and Chapter 7 of the Basin Plan, the Basin Management Committee (BMC) established a groundwater monitoring program to provide the BMC, parties to the adjudication, private Basin water users and public agencies with updated information on groundwater resources in the Los Osos Basin. The final results, including water levels and results from the First Water and Upper Aquifer monitoring, will be included in the 2022 Annual Report.

Station ID	Well Name	Basin Plan	Aquifer	Date	НСО3	Total Hardness	Cond	рН	TDS	CI	NO3-N	SO4	Ca	Mg	K	Na
Station ib	Well Name	Well ID	Zone		mg/l	mg/l	µmhos/ cm		mg/l	mg/l	mg/l	mg/l	mg/l	mg/l	mg/l	mg/l
	Sand Spit #1			3/14/2005	180	4600	16000	7.3	8900	5400	ND	430	770	640	20	1300
30S/10E-11A2	East	LA2	D	10/21/2015	150	6640	17700	7.4	13100	6300	ND		1030	990	31	1560
	Last			11/5/2020	220	6700	18000	7.7	15300	5890	ND	777	1140	936	38	1560
				2/14/2005	350	370	1300	8.1	840	77	ND		51	58		110
				11/20/2009	300	360	1150	7.5	732	83			51	58		95
				7/24/2014	360	489	1290	7.7	780	105			69		5	
				4/22/2015	360	475	1290	7.8	810	112	ND		65		5	
				10/1/2015	250	486	1280	7.3	840	117	ND		68		4	85
				4/20/2016	330	524	1370	n/a	840	151	ND		73		5	
				10/10/2016	350	497	1370	7.1	930	173			69			81
205/405 42 14				4/11/2017	350	541	1380	7.5	880	167	ND		75			81
	MBO5 DWR		_	10/4/2017	300	543	1370	7	850	162			76			
30S/10E-12J1	Obs.	LA11	E	4/10/2018	350	595	1390	7.6		173		_	85			
				10/2/2018	350	497	1340	7.4	870	160			69			_
				4/9/2019	350	539	1430	7.4	860	196			76			85
				10/2/2019	250	290	1520	7.6	1000	187	ND		80		5	
				4/14/2020	350	667	1580	7	950	222	ND		81	113		
				10/1/2020	350	763	1650		1040	242	ND		85		5	
				4/5/2021	345	612	1630	7.6	1050	256			88			
				10/6/2021	340	569	1710	7.3	1020	258			83			
				4/13/2022	330	620	1800	7.3	1020	287	ND		90			87
				10/6/2022	350	633	1720	7.7	1220	279	ND		89		5	
				11/7/2019	210	312	1310	7.7	760	136			69		4	140
				4/8/2020	310	204	943	7.1	560	68			44	23	2	101
000/405 405:				10/8/2020	340	263	920	7.1	490	52			51	33	2	72
30S/10E-13Bb	Lupine Zone D	LA41	D	4/14/2021	333	289	855	7.9	505	66			53			
				10/11/2021	340	309	812	7.2	460	48			58			64
				4/12/2022	330	309	818	8.3	500	47	ND		58		2	
				10/11/2022	340	315	766	7.6	470	48	ND	71	62	39	2	57

Ctation ID	Mall Name	Basin Plan	Aquifer	Data	НСО3	Total Hardness	Cond	рН	TDS	CI	NO3-N	SO4	Ca	Mg	K	Na
Station ID	Well Name	Well ID	Zone	Date	mg/l	mg/l	µmhos/ cm		mg/l	mg/l	mg/l	mg/l	mg/l	mg/l	mg/l	mg/l
				11/6/2019	210	2090	5330	7	4750	1460	1.3	224	388	272	6	182
				4/7/2020	240	3300	7360	7.6	6340	2190	0.3	202	569	458	7	203
				10/7/2020	270	4100	8220	6.9	7930	2220	ND	192	720	560	8	217
30S/10E-13Ba	Lupine Zone E	LA40	Е	4/15/2021	274	3760	8590	7.4	6760	2510	ND	217	558	576	7	210
				10/13/2021	270	3540	8930	7.4	7430	2910	ND	201	544	530	6	190
				4/14/2022	270	3780	8790	7.3	6790	2410	ND	187	523	601	6	178
				10/12/2022	280	3860	8860	7.5	8340	2900	ND	221	569	594	7	186
				12/20/2004	72	230	720	7.1	410	150	1.6	14	38	33	1.4	29
				1/14/2010	35	260	778	6	435	200	1.6	13	41	38	1.5	33
				7/24/2014	80	418	1200	7.3	910	303	1.7	16	67	61	2	39
				4/22/2015	80	431	1230	7.1	750	331	1.9	20	69	63	2	
				10/5/2015	70	460	1280	7	950	329	1.7	19	74	67	2	
				4/26/2016	80	412	1170	7.1	840	299	1.8	18	66	60	2	
30S/10E-13J1*				10/12/2016	60	509	1430	6.8	1100	389	1.8	26.7	82	74	2	
Highlighted				4/10/2017	80	327	957	6.9	720	300	2.6	14.7	52	48	2	
chloride values				10/12/2017	80	245	702	6.9	510	220	3.4	12.5	39	36	2	33
have been	GSWC Rosina	LA10	D,E	4/24/2018	70	188	620	7.4	400	190	4.3	12.3	29	28	1	29
adjusted for				10/9/2018	70	265	730	7.1	450	210	3.2	12.7	42	39	2	
wellbore leakage				4/15/2019	80	251	744	7	600	174	1.9	10.4	38	38	2	31
wellbore leakage				10/14/2019	80	332	961	7.1	830	229	2	12.7	54	48	1	33
				4/21/2020	80	353	1310	6.4	970	250	2.1	14.2	59	50	2	
				10/7/2020	70	183	618	7.6	430	310	4.6	11.3	29	27	1	33
				4/6/2021	81	405	1110	7.6	815	258	2.1	16.1	66	58	2	
				10/8/2021	80	413	1180	7.2	790	289	2.1	16.8	65	61	2	
				4/18/2022	70	192	612	7.1	420	220	5.8	14.9	29	29	1	37
				12/5/2022	90	327	911	7.7	690	235	2	13.4	52	48	2	33

Station ID	Well Name	Basin Plan	Aquifer	Date	HCO3	Total Hardness	Cond	рН	TDS	CI	NO3-N	SO4	Ca	Mg	K	Na
Cidion ib	Well Name	Well ID	Zone	Dute	mg/l	mg/l	µmhos/ cm		mg/l	mg/l	mg/l	mg/l	mg/l	mg/l	mg/l	mg/l
				11/22/2004	51	810	2900	7.3		810			60	120	4.7	210
				12/9/2009	55	1100	3740	7.1	2170	1100			160	160	4.8	370
				8/4/2014	60	757	3340	7.1	2450	990			117	113	5	382
				4/21/2015	60	739	3430	7.3	1930	950			117	113	5	382
				10/6/2015	30	756	3370	7.1	2140	960			115	114	5	342
				4/20/2016	50	726	3520	7.2	2190	941	0.7	179	113	108	5	400
30S/10E-13M2				10/19/2016	70	722	3420	7.4	2190	943			113	107	4	398
4/1/2021 sample				4/17/2017	60	733	3380	6.8	2060	907	0.6		114	109	4	413
results show				10/5/2017	60	738	3350	7.5	2190	960	0.7		116	109	5	411
Upper Aquifer	Howard East	LA31	C,D	4/24/2018	70	664	3370	7.2	2020	946			103	99	4	367
influence due to				10/17/2018	60	740		7.3	2180	834	0.6		115	110	5	414
reduced pumping				4/3/2019	70	640	3290	7.8	2010	940			103	93	4	341
				10/3/2019	70	574	3120	7.4	2120	827	0.7		90	85	4	340
				4/9/2020	70	519	2970	7.8	1740	738			86	74	4	258
				10/1/2020	70	774	3330	8	2080	844	0.7	169	94	131	5	495
				4/1/2021	218	187	1010	8.3	581	161	2.9		31	27	20	113
				11/4/2021	70	509	2780	7.9	1700	629			77	77	4	305
				5/11/2022	70	388	2550	7.6	1540	578			60	58	3	303
				10/6/2022	70	506	2520	8.3		636			79	75	4	268
				11/23/2004	42	80		6.9		67	5.9		13	12	1.7	38
				11/19/2009	41	89		6.8	267	73		11	15	13	1.4	38 38
				7/24/2014	50 50	100	438	7.4	270	76 77	7.7	10 11	17 16	14 14	2	38 38
				4/21/2015		98	445 422	6.9	280						2	38
				10/6/2015	40	98		7.2	310	75 76			16	14	1	38
				4/20/2016	20 50	97.5	446 470	7	320	76		12 12	16 17	14	1	40
				10/13/2016 4/11/2017	50	104 100	470	7.4	320 270	77	7.2		17	15 14	1	38
				10/2/2017	30	95	434	7.4	290				15	14	1	36
30S/10E-13N	S&T #5	LA8	D	4/11/2018	60	104	440	7.2	260	76 79			17	15	1	39
303/10E-13N	301 #3	LAO	D	10/3/2018	60	104	430	6.5	340	66			18	15	2	40
				4/3/2019	50	107	434	6.3	250	75			17	14		36
				10/7/2019		95		7.6		77			15		1	37
				4/13/2020		104		8		75		14.5	17	15	2	37
				10/1/2020	60	104		7.9		76		14.4	17	16	1	40
				4/6/2021	63	103		7.4	302	78 78		13.1	17	15	1.4	38
				10/8/2021	60	103		7.8	290	77		13.3	17	16	2	41
				4/13/2022	60	106		8.1	270	76			16	16	1	40
				10/4/2022	60	108		7.4	280	70 77	6.6		17	16	2	38
	Sand Spit #3			3/15/2005	100	3600		8	17000	8500			1200	130		4300
30S/10E-14B2	Deep	LA3	D	10/21/2015		7140		11	24700					20		4040

Station ID	Well Name	Basin Plan	Aquifer	Date	НСО3	Total Hardness	Cond	рН	TDS	CI	NO3-N	SO4	Ca	Mg	K	Na
Station ib	vven rvanne	Well ID	Zone	Date	mg/l	mg/l	µmhos/ cm		mg/l	mg/l	mg/l	mg/l	mg/l	mg/l	mg/l	mg/l
				12/20/2004	64				310	110			22	19	1.6	50
				11/20/2009	60		611	7.1	347	130		22	23	22	1.6	52
				7/24/2014	40			7.6	240	46			11	10	1	32
				4/22/2015	70			7.3	320	95			19	17	2	45
				10/5/2015	50			7.6	270	50			12	11	1	34
				4/26/2016	70			7	300	90			18	17	2	44
				10/12/2016			506	7.1	320	93			18		1	44
				4/10/2017	70		490	7	310	89			18		1	43
				10/12/2017	70		484	7	270	89			19	17	2	46
30S/10E-24C1	GSWC Cabrillo	LA9	D	4/24/2018	70		486	7.8	300	90			18	17	1	43
				10/9/2018	60			6.9	280	76		17.2	21	20	2	50
				4/15/2019	70	112	488	7.1	310	92		15.6	17	17	2	45
				10/14/2019					no sam							1
				4/21/2020	300		674	6.71	370	37		28.4	3		2	
				10/7/2020	60		460	7.4	270	75		13.1	16		1	40
				4/6/2021	63	98.6		7.89	287	78			16	15	1	39
				10/8/2021	60		490	7.7	280	86			17	17	2	44
				4/18/2022	70			7.23	330	93			19	19	2	46
				10/19/2022	70			7.4	310	93			19	19	2	48
				11/18/2004	250			7.5	410	73			44	40	2.3	48
				11/19/2009	220	290		7.4	465	92			46	42	1.9	53
				7/23/2014	290	303	876	7.6	460	91			49	44	2	54
				4/21/2015	290	305	897	7.7	500	101	ND		48	45	2	59
				10/6/2015	280	298	828	7.4	490	91	ND		47	44	2	55
				4/20/2016	190	307	907	7.7	520	91	ND		49	45	2	54
				10/11/2016	280	278	827	4.9	490	93			44	41	2	52
				4/10/2017	300	294	839	7.3	480	91	ND		47	43	2	54
000//45 500		1.440	_	10/4/2017	220	305	826	6.5	470	92			48	45	2	56
30S/11E-7Q3	LOCSD 8th St.	LA12	D	4/10/2018	300	319		7.7	440	93			52	46	2	56
				10/2/2018	290	283	822	7.3	470	78			46	41	1	53
				4/9/2019	300	301	844	7.5	480	94			48	44	2	53
				10/2/2019				8		91		50.9				56
				4/16/2020	310		883	7.8		94		54.7	48	44	2	52
				10/5/2020	300		891	7.9		89		49.6	51	47	2	57
				4/5/2021	305	297	849	7.7	504	94			48	43	2	54
				10/6/2021	300	283		7.5	510	95			46	41	2	51
				4/13/2022	300			7.4	490	94		51.5	43	41	2	50
				10/4/2022	310	285	839	7.9	500	94	שא	51.5	45	42	2	52

Station ID	Well Name	Basin Plan	Aquifer	Date	HCO3	Total Hardness	Cond	рН	TDS	CI	NO3-N	SO4	Ca	Mg	K	Na
Station ib	Well Name	Well ID	Zone	Date	mg/l	mg/l	µmhos/ cm		mg/l	mg/l	mg/l	mg/l	mg/l	mg/l	mg/l	mg/l
				1/14/2005	150	150	440	7.5	290	34			24	22	1.4	28
				11/20/2009	120	160	455	7.3	255	42			25	23	1.3	
				7/23/2014	150	166	500	7.6	270	43			27	24		
				4/21/2015	150	157	481	7.6	270	49		13	25	23		28
				10/1/2015	120	164	475	7.4	290	44			26	24		28
				4/19/2016	150	164	476	6.9	290	45			26	24		29
				10/13/2016	140	161	521	7.3	290	46			25	24	1	29 29
				4/13/2017	150	164	466	7.3	300	46			26	24	1	29
	So. Bay Obs.			10/11/2017	150	168	476	7.7	260	47	7.2		26	25	1	29
30S/11E-17E8	Middle	LA22	D	4/16/2018	150	165	473	6.4	310	47	6.7		25	25	1	29
	Middle			10/10/2018	150	160	471	7.5	250	43		15	26	23	1	28
				4/10/2019	180	153	466	7.2	290	46		13.6	25	22	1	28
				10/9/2019	150	155	485	7.3	270	49		_	24	23	1	28
				4/14/2020	160	164	482	8	280	48		14.9	26	24	1	27
				10/6/2020	160	181	506	7.5	340	47	6.7		28	27	1	30
				4/8/2021	159	154	470	7.5	329	46	5.8	12.5	24	23	1	27
				10/19/2021	170	181	480	7.4	310	41	5.8		28	27	1	29
				4/20/2022	160	178	518	7.6	320	43	7.4	14.6	27	27	1	29
				10/17/2022	180	213	485	7.4	300	45		16.5	31	33		32
				Jan 2003	250	-	510	7.1	290	37			41	25		
				11/20/2009	230	220	638	7.3	357	41	0.5		35	33	1.7	37
				7/24/2014	280	232	646	7.7	370	37	0.5	24	37	34		
				4/22/2015	290	234	653	7.4	360	43			36	35		
				10/5/2015	280	227	614	7.2	370	38			35	34	2	
				4/26/2016	230	227	629	7.1	360	39	0.6		35	34	2	_
				10/12/2016	290	221	631	7	370	40	0.6	25.2	34	33	2	_
				4/10/2017	280	227	624	7.2	380	39	0.6	26.7	35	34	2	
	GSWC So.			10/12/2017	260	240	583	6.6	320	41	0.7		37	36	2	
30S/11E-17N10	Bay #1	LA20	C,D,E	4/24/2018	200	166	515	7.4	330	43	3.2	23.2	27	24	2	
	Day #1			10/9/2018	290	273	632	7.2	340	38	0.6	29.2	42	41	3	
				4/15/2019	200	181	559	7.4	310	42	3.1	21.7	28	27	2	
				10/14/2019	290	221	626	7.2	380	41	0.7	29	34	33	2	40
				4/21/2020	300	230	705	7	400	50	0.7	26.9	36	34	2	42
				10/7/2020	290	227	654	7.5	350	40	0.7	27	35	34	2	
				4/6/2021	204	178	529	7.9	329	43	3	21.1	29	26	2	33
				10/7/2021	290	245	633	6.8	340	40	0.7	27.8	37	37	2	
				4/18/2022	280	242	636	7.4	360	39	0.7	26.6	36	37	2	
				10/19/2022	300	245	616	7.6	330	40	0.7	26.4	37	37	2	43

Station ID	Well Name	Basin Plan	Aquifer	Date	HCO3	Total Hardness	Cond	рН	TDS	CI	NO3-N	SO4	Ca	Mg	K	Na
Station ib	Well Name	Well ID	Zone	Date	mg/l	mg/l	µmhos/ cm		mg/l	mg/l	mg/l	mg/l	mg/l	mg/l	mg/l	mg/l
				1/19/2005	260	290	650	7.5	370	33			62	33	2.5	28
				11/20/2009	230	220	620	7.5	378	32	ND		51	24	1.8	23
				7/24/2014	290	271	647	7.5	380	28			56	32	2	27
				4/21/2015	290	265	634	7.7	400	33			55	31	2	27
				10/19/2015	230	256	621	7.3	370	29			53	30	2	26
				4/20/2016	190	265	700	7.5	390	31	ND		55	31	2	26 26 27
				10/18/2016	290	256	615	6.8	370	31	ND		53	30	2	26
				4/12/2017	290	274	616	7.5	450	31	ND		57	32	2	27
	10th St. Obs.			10/10/2017	220	271	619	7.8	350	30	ND		56	32	2	27
30S/11E-18K8	East (Deep)	LA18	E	4/17/2018	290	260	625	7.3	390	33	ND		53	31	2	27
	Last (Deep)			10/10/2018	290	254	608	7.5	360	31	ND		54	29	2	26
				4/10/2019	290	245	620	7.6	380	32	ND		52	28	2	25
				10/9/2019	290	253	647	7.9	390	33		40.5	52	30	2	26
				4/14/2020	290	269	629	7.5	400	33		40.2	55	32	2	26
				10/22/2020	300	247	669	7.5	370	32	ND		51	29	3	26
				4/12/2021	298	267	621	7.6	389	32		41.2	54	32	2	27
				10/19/2021	300	287	657	7.4	400	32	ND		59	34	2	28
				4/15/2022	290	257	638	8.3	420	31	ND		52	31	2	25
				10/10/2022	310	278	613	8.0	400	33	ND		57	33	2	29
				May 2002	250		550	6.9	320	37	0.2		31	32		39
				11/20/2009	180	160	539	7.2	307	36	1	27	27	24	1.3	32
				7/23/2014	220	190	546	7.7	300	32	1	20	30	28	1	35
				4/21/2015	190	108	504	7.6	270	38			17	16		27
				10/6/2015	50	62	248	7.2	190	31	5.9		10	9	ND	21
				4/20/2016	130	121	382	7.5	220	32	3.3		19	18	1	27
				10/11/2016	200	168	511	6.6	270	36	1.2		26	25	1	34
				4/10/2017	190	155	461	7.3	270	35	1.9		24	23	1	31
	LOCSD 10th			10/9/2017	200	168	493	7.6	270	36	1.4		26	25	1	33
30S/11E-18K9	St.	LA32	C,D	4/10/2018	50	75.2	256	7.7	150	35	6.5		12	11	ND	23
				10/2/2018	210	168	492	7.3	270	36	1.3		26	25	ND	33
				4/9/2019	200	172	474	7.6	270	34		21.5	26	26	1	33
				10/2/2019		185		7.4	310	36			28			35
				4/16/2020		72.7	272	8.1	190	35			11	11	ND	20
				10/6/2020	60	68.6	246	8	180	30	4		11	10	ND	21
				4/5/2021	143	128	390		247	34	2.1		20	19	1	27
				10/6/2021	60	68.6		7.7	150	30			11	10	ND	20
				4/13/2022	70	66.1	262	7.6	150	30			10	10	ND	20
				10/6/2022	200	211	461	7.7	260	38	1.4	23.5	32	32	2	58

Station ID	Well Name	Basin Plan	Aquifer	Date	НСО3	Total Hardness	Cond	рН	TDS	CI	NO3-N	SO4	Ca	Mg	K	Na
Station ID	vveii Name	Well ID	Zone	Date	mg/l	mg/l	µmhos/ cm		mg/l	mg/l	mg/l	mg/l	mg/l	mg/l	mg/l	mg/l
				4/15/2019	290	230	619	8.1	350	38	ND	27.4	33	36	2	41
				10/14/2019	300	225	628	7.2	370	37	ND	28.6	34	34	1	41
				4/21/2020	300	236	674	6.9	370	37	0.2	28.4	37	35	2	
30S/11E-18K	GSWC Los	LA39	D	10/7/2020	300	227	657	7.4	360	37	ND	28.2	35	34	2	
303/11L-10K	Olivos #5	LASS		4/6/2021	301	226	629	8.0	382	38	ND	25.8	34	34	2	
				10/8/2021	300	253	638	7.4	360	37	ND	29.3	37	39	2	
				4/18/2022	250	209	561	7.6	330	34	ND	17.8	31	32	2	
				10/19/2022	310	236	617	7.6	330	37	ND	28	37	35	2	
			D,E	11/18/2004	220	330	880	7.3	420	120	ND	31	54	48	2.2	
				11/19/2009	200	590	1460	7.2	890	360	0.4	39	94	86	2	
				7/23/2014	250	293	783	7.8	390	90		26	48	42	2	
				4/29/2015	80	78	348	7.4	230	43	5	10	13	11	ND	30
				10/28/2015	230	288	782	7.4	420	104	0.6	29	46	42	ND	
				4/27/2016	230	264	796	7.3	450	93	0.9	28	43	38	2	
				10/11/2016	200	221	694	7	380	91	1.7	25.5	36	32	1	00
				10/5/2017	180	306	768	7.6	400	102	0.7	27	50	44	2	
30S/11E-18L2**	LOCSD	LA15		4/10/2018	250	311	767	7.3	420	100	0.8	32.4	52	44	2	
305/11E-18L2***	Palisades	LATS	D	10/23/2018	250	288	772	7.7	440	83	0.6		48	41	1	9
			U	4/9/2019	250	301	774	7.4	460	102	0.8		48	44	1	38
				11/14/2019	210	303	806	7.8	430	107	0.7	32.9	49	44	2	
				4/16/2020	260	299	832	7.7	460	109	0.8		49	43	2	
				10/5/2020	250	319	841	7.8	450	109	0.7	29.7	52	46	2	
				4/6/2021	234	290	780	7.7	444	108	1	27.2	47	42	2	
				10/6/2021	250	295	856	7.3	490	107	0.5	32.8	49	42	2	37
				4/13/2022	250	330	876	7.3	470	116	0.5	30.3	53	48	2	43
				10/4/2022	250	326	885	7.7	610	138	0.8	31.2	53	47	2	40

ND = Not Detected

Chloride Metric Wells in Green (13J1 weighted x2); current chloride concentrations in red

*Chloride concentrations at 13J1 can vary seasonally by 100+ mg/l and are affected by well production and borehole leakage, so fluctuations are expected.

Legend and Detection Limits

	Description	Practical Quantitation Limit*	
HCO3	Bicarbonate Alkalinity in mg/L CaCO3	10.0	-
Total Hard	Total Hardness in mg/L CaCO3		
Cond	Electrical Conductance in µmhos/cm	1.0	
рН	pH in pH units		
TDS	Total Dissolved Solids in mg/L	20.0	
CI	Chloride concentration in mg/L	1.0	
NO3-N	Nitrate as Nitrogen concentration in mg/L	0.1	
SO4	Sulfate concentration in mg/L	2.0	
Ca	Calcium concentration in mg/L	1.0	
Mg	Magnesium concentration in mg/L	1.0	
K	Potassium concentration in mg/L	1.0	
Na	Sodium concentration in mg/L	1.0	

^{*}where dilution not required

*where dilution not required

^{**}Water from 18L2 affected by wellbore leakage/upper aquifer influence when inactive

FALL 2022 DRAFT

Chloride and Water Level Metric Lower Aquifer

